



REGIONAL SPECIALISED METEOROLOGICAL CENTRE-TROPICAL CYCLONES, NEW DELHI TROPICAL CYCLONE ADVISORY NO. 25

DEMS-RSMC TROPICAL CYCLONES NEW DELHI DATED 14.05.2023

FROM: RSMC -TROPICAL CYCLONES, NEW DELHI

TO: STORM WARNING CENTRE, NAYPYI TAW (MYANMAR)
STORM WARNING CENTRE, BANGKOK (THAILAND)
STORM WARNING CENTRE, COLOMBO (SRILANKA)
STORM WARNING CENTRE, DHAKA (BANGLADESH)
STORM WARNING CENTRE, KARACHI (PAKISTAN)
METEOROLOGICAL OFFICE, MALE (MALDIVES)
OMAN METEOROLOGICAL DEPARTMENT, MUSCAT (THROUGH RTH JEDDAH)
YEMEN METEOROLOGICAL SERVICES, REPUBLIC OF YEMEN (THROUGH RTH JEDDAH)
NATIONAL CENTRE FOR METEOROLOGY, UAE (THROUGH RTH JEDDAH)
PRESIDENCY OF METEOROLOGY AND ENVIRONMENT, SAUDI ARABIA (THROUGH RTH JEDDAH)
IRAN METEOROLOGICAL ORGANISATION, (THROUGH RTH JEDDAH)
QATAR METEOROLOGICAL DEPARTMENT (THROUGH RTH JEDDAH)

TROPICAL CYCLONE ADVISORY NO. 25 FOR NORTH INDIAN OCEAN (THE BAY OF BENGAL AND ARABIAN SEA) VALID FOR NEXT 120 HOURS ISSUED AT 0320 UTC OF 14.05.2023 BASED ON 0000 UTC OF 14.05.2023

SUBJECT: EXTREMELY SEVERE CYCLONIC STROM "MOCHA" (PRONOUNCED AS "MOKHA") OVER NORTHEAST AND ADJOINING EASTCENTRAL BAY OF BENGAL

THE EXTREMELY SEVERE CYCLONIC STORM "MOCHA" (PRONOUNCED AS "MOKHA") OVER EASTCENTRAL BAY OF BENGAL MOVED NEARLY NORTH-NORTHEASTWARDS WITH A SPEED OF 17 KMPH DURING PAST 06 HOURS AND LAY CENTERED AT 0000 UTC OF TODAY, THE 14TH MAY 2023 OVER NORTHEAST AND ADJOINING EASTCENTRAL BAY OF BENGAL NEAR LATITUDE 18.7°N AND LONGITUDE 91.5°E, ABOUT 790 KM NORTH-NORTHWEST OF PORT BLAIR (INDIA, 43333), 300 KM SOUTH-SOUTHWEST OF COX'S BAZAR (BANGLADESH, 41992) AND 210 KM SOUTHWEST OF SITTWE (MYANMAR, 48062).

IT IS VERY LIKELY TO MOVE NORTH-NORTHEASTWARDS AND CROSS SOUTHEAST BANGLADESH AND NORTH MYANMAR COASTS BETWEEN COX'S BAZAR (BANGLADESH, 41992) AND KYAUKPYU (MYANMAR, 48071), CLOSE TO SITTWE (MYANMAR, 48062) AROUND 0600 UTC OF 14TH MAY, 2023 AS AN EXTREMELY SEVERE CYCLONIC STORM WITH MAXIMUM SUSTAINED WIND SPEED OF 180-190 KMPH GUSTING TO 210 KMPH.

FORECAST TRACK AND INTENSITY ARE GIVEN BELOW:

DATE/TIME (UTC)	POSITION (LAT. ⁰ N/ LONG. ⁰ E)	MAXIMUM SUSTAINED SURFACE WIND SPEED (KMPH)	CATEGORY OF CYCLONIC DISTURBANCE		
14.05.23/0000	18.7/91.5	210-220 GUSTING TO 240	EXTREMELY SEVERE CYCLONIC STORM		
14.05.23/0600	20.0/92.4	180-190 GUSTING TO 210	EXTREMELY SEVERE CYCLONIC STORM		
14.05.23/1200	21.3/93.4	120-130 GUSTING TO 145	VERY SEVERE CYCLONIC STORM		
14.05.23/1800	23.0/94.7	50-60 GUSTING TO 70	DEEP DEPRESSION		
15.05.23/0000	24.6/96.0	40-50 GUSTING TO 60	DEPRESSION		
15.05.23/0600	26.3/97.4	25-35 GUSTING TO 45	LOW PRESSURE		

THE MAXIMUM SUSTAINED SURFACE WIND SPEED IS 115 KNOTS GUSTING TO 125 KNOTS. THE ESTIMATED CENTRAL PRESSURE IS ABOUT 938HPA. SEA CONDITION IS PHENOMENAL OVER NORTHEAST AND ADJOINING EAST CENTRAL BAY OF BENGAL AND HIGH AND VERY HIGH OVER ADJOINING NORTHEAST BAY OF BENGAL AND ROUGH TO VERY ROUGH OVER ADJOINING WEST CENTRAL BAY OF BENGAL.

AS PER INSAT 3D IMAGERY, INTENSITY IS T 6.0. EYE IS SEEN CLEARLY. EYE DIAMETER IS 35 KM AND EYE TEMPERATURE MINUS 18 DEG CELSIUS. ASSOCIATED BROKEN LOW AND MEDIUM CLOUDS WITH EMBEDDED INTENSE TO VERY INTENSE CONVECTION LAY OVER NORTH ADJOINING EAST CENTRAL BAY OF BENGAL BETWEEN LAT 15.0N TO 22.0N LONG 88.5E TO 94.0E AND NORTH MYANMAR COAST AND NORTH MYANMAR COAST. MINIMUM CLOUD TOP TEMPERATURE (CTT) IS MINUS 93 DEG CELSIUS.

AT 0000 UTC A BUOY (23092) NEAR 17.4°N/89.1°E REPORTED MEAN SEA LEVEL PRESSURE OF 996.2 HPA, AND ANOTHER BUOY (23459) NEAR 13.9°N/86.9°E REPORTED MEAN SEA LEVEL PRESSURE OF 1004 HPA AND MAXIMUM SUSTAINED WIND SPEED OF $360^{0}/1.9$ KTS.

STORM SURGE GUIDANCE (GRAPHICS ATTACHED) FOR NORTH MYANMAR AND ADJOINING SOUTHEAST BANGLADESH COASTS:

STORM SURGE WITH HEIGHT OF ABOUT 3-3.5 M ABOVE THE ASTRONOMICAL TIDE IS LIKELY TO INUNDATE LOW LYING AREAS OF NORTH MYANMAR AND ADJOINING SOUTHEAST BANGLADESH COASTS DURING THE TIME OF LANDFALL.

REMARKS:

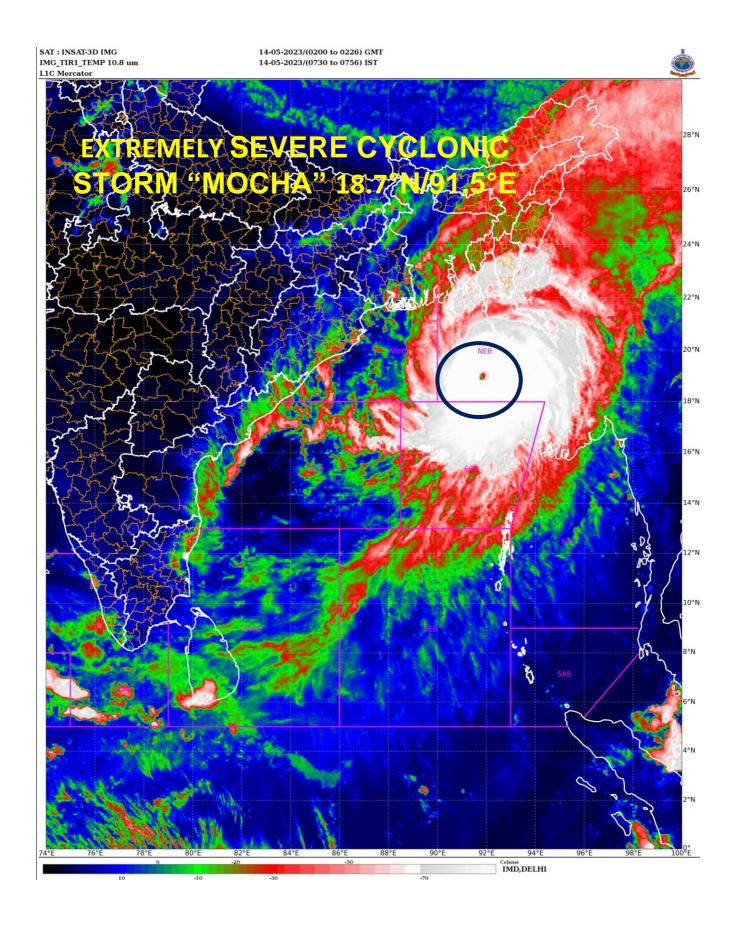
THE TROPICAL CYCLONE HEAT POTENTIAL (TCHP) IS ABOUT 50-75 KJ/CM² UPTO NORTHEAST BAY OF BENGAL AND REDUCES MARGINALLY NEAR THE BANGLADESH MYANMAR COAST. SEA SURFACE TEMPERATURE (SST) HAS DECREASED AND IS AROUND 30°C OVER EASTCENTRAL BOB AND ALONG FORECAST TRACK. TOTAL PRECIPITABLE WATER IMAGERY IS INDICATING DRY AIR FROM INDIA REACHING THE SOUTHERN SECTOR IN THE OUTER CORE OF THE SYSTEM.

THE LOW LEVEL VORTICITY AT 850 HPA IS AROUND 300X10⁻⁶S⁻¹ WHICH LIES AROUND THE SYSTEM CENTRE WITH VERTICAL EXTENSION UPTO 200 HPA LEVELS. LOW LEVEL CONVERGENCE REMAINS AS AROUND 50 X10⁻⁵ S⁻¹. THE UPPER LEVEL DIVERGENCE REMAINS AS 30-40 X10⁻⁵S⁻¹ AND IT IS NORTHEAST-SOUTHWEST ORIENTED. THE VERTICAL WIND SHEAR IS STRONG (25-35 KNOTS) NORTH OF THE SYSTEM CENTER AND ALSO OVER NORTHEAST BAY OF BENGAL AND ALONG & OFF BANGLADESH-MYANMAR COASTS. THE ENVIRONMETAL CONDITIONS WITH POLEWARD OUTFLOW, WARM SST, HIGHER VALUES OF LOW LEVEL VORTICITY, CONVERGENCE AND DIVERGENCE ARE FAVOURING THE SYSTEM TO MAINTAIN ITS CURRENT INTENSITY.

THERE IS AN ANTICYCLONIC CIRCULATION OVER NORTHEAST THAILAND AND ADJOINING AREAS. DEEP LAYER MEAN WINDS INDICATE THAT THE SYSTEM IS EMBEDDED IN THE WESTERLY FLOW. UNDER THE INFLUENCE OF THESE SYSTEMS, IT IS LIKELY TO MOVE NORTH-NORTHEASTWARDS.

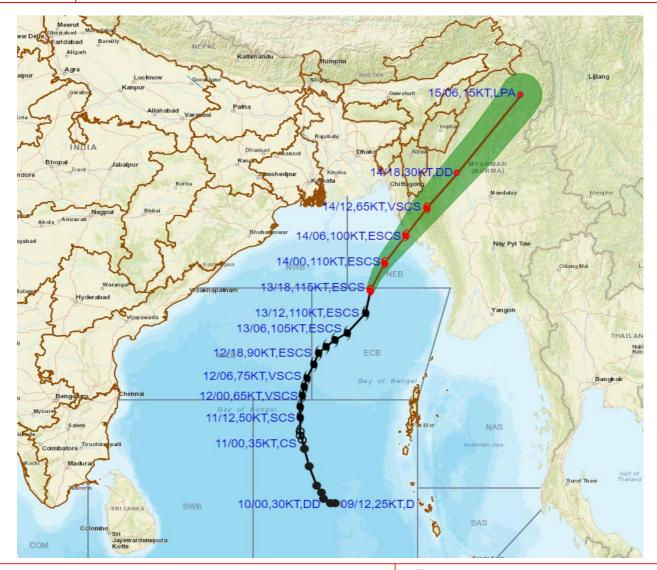
IN VIEW OF ALL THE ABOVE, THE EXTREMELY SEVERE CYCLONIC STORM "MOCHA" IS VERY LIKELY TO MOVE NORTH-NORTHEASTWARDS AND CROSS SOUTHEAST BANGLADESH AND NORTH MYANMAR COASTS BETWEEN COX'S BAZAR (BANGLADESH, 41992) AND KYAUKPYU (MYANMAR, 48071), CLOSE TO SITTWE (MYANMAR, 48062) AROUND 0600UTC OF 14TH MAY, 2023 AS AN EXTREMELY SEVERE CYCLONIC STORM WITH MAXIMUM SUSTAINED WIND SPEED OF 180-190 KMPH GUSTING TO 210 KMPH.

(ARULALAN. T) SCIENTIST-C RSMC NEW DELHI





OBSERVED AND FORECAST TRACK ALONGWITH CONE OF UNCERTAINITY OF EXTREMELY SEVERE CYCLONIC STORM MOCHA OVER EASTCENTRAL BAY OF BENGAL BASED ON 1800 UTC (2330 IST) OF 13TH MAY 2023.



DATE/TIME IN UTC IST=UTC + 0530

L: LOW PRESSURE AREA

WML: WELL MARKED LOW PRESSURE AREA

D: DEPRESSION (17-27 KT)

DD: DEEP DEPRESSION (28-33 KT) CS: CYCLONIC STORM (34-47 KT) SCS: SEVERE CYCLONIC STORM (48-63KT)

VSCS: VERY SEVERE CYCLONIC STORM (48-63KT)

ESCS: EXTREMELY SEVERE CYCLONIC STORM (90-119 KT)

Sucs: Super Cyclonic Storm (2 120 KT)

•	LESS THAN 34 KT
9	34-47 KT
9	≥ 48 KT
	OBSERVED TRACK
	FORECAST TRACK
	CONE OF UNCERTAINTY

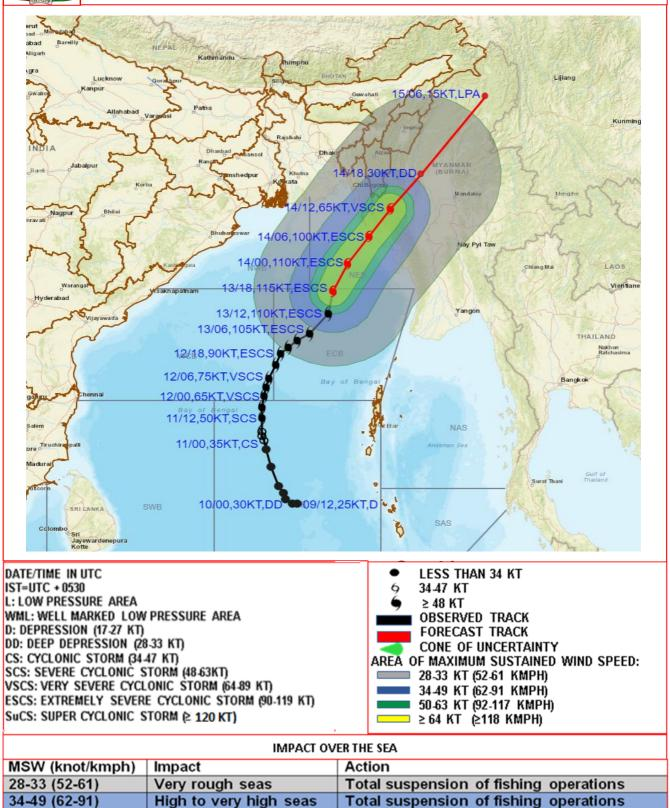
Forecast distance (km) and direction of the centre from nearest 5 coastal stations										
Forecast Date and Time	Lead Period	Lat	Lon	Station 1	Station 2	Station 3	Station 4	Station 5		
13.05.23/1800	0	17.9	91.0	MANAUNG (308,WSW)	KYAUKPYU (318,WSW)	SITTWE (318,SW)	TEKNAF (357,SSW)	SANDOWAY (360,W)		
14.05.23/1800	24	23	94.7	KALEWA (47,ESE)	KALEMYO (69,ESE)	MAWLAIK (76,SSE)	FALAM (105,E)	GANGAW (110,NNE)		



50-63 (92-117)

≥ 64 (≥118)

OBSERVED AND FORECAST TRACK ALONGWITH QUADRANT WIND DISTRIBUTION OF EXTREMELY SEVERE CYCLONIC STORM MOCHA OVER EASTCENTRAL BAY OF BENGAL BASED ON 1800 UTC (2330 IST) OF 13TH MAY 2023.



Total suspension of fishing operations

Total suspension of fishing operations

Very high seas

Phenomenal

storm surge

